Learning From Fukushima Dai-ichi

Richard L. Garwin IBM Fellow Emeritus IBM Thomas J. Watson Research Center P.O. Box 218, Yorktown Heights, NY 10598 <u>RLG2@us.ibm.com</u>, <u>www.fas.org/RLG/</u>, <u>www.garwin.us</u>

> Presented at IBM Thomas J. Watson Research Center Yorktown Heights, NY 10598

> > November 16, 2011

11/12/2011

11_16_2011 YKT Fukushima1a.doc Learning From Fukushima Dai-ichi Richard L. Garwin

<u>Abstract</u>

A tsunami caused by the magnitude 9.0 Tohoku Earthquake of 11 March 2011 of the northeast coast of Japan drowned the emergency diesel generators of five boiling-water reactors at Fukushima Dai-ich, resulting in station blackout and the meltdown of the three reactor cores that were in operation at the time. Although emergency injection of seawater was improvised to remove the decay heat from the reactors, it was too late to avoid boiling off of much of the water in the reactor pressure vessels and the reaction with steam of the zirconium alloy "clad" of the fuel rods in the reactor with the evolution of hydrogen, which in turn overpressurized the massive concrete containment of the reactor and compelled venting of the hydrogen and some of the radioactive material from the reactor. This paper reports the course of events, the resulting contamination of the environment and the evacuation of 180,000 inhabitants, the efforts to prevent further damage to the reactors and spent fuel pools, and how the world can learn to prevent such accidents and to better alert and inform the public of the hazards and how they can protect themselves.

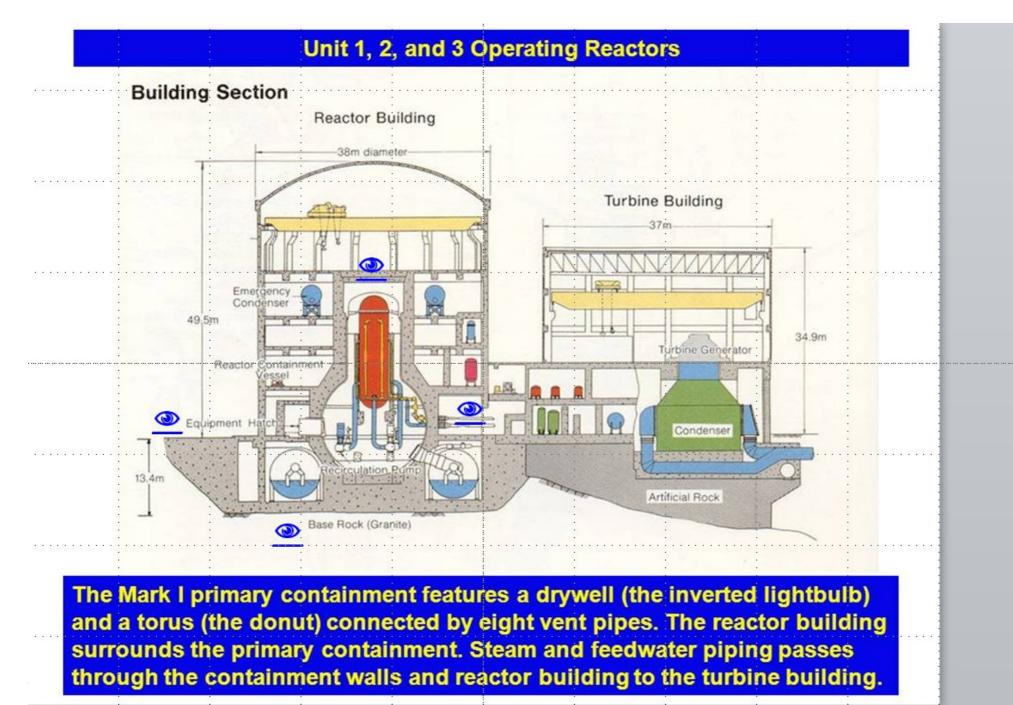
On March 11, 2011 an intense earthquake off the northeast coast of Japan, ranked as magnitude 9.0, severely tested Japan's earthquake code and discipline. The country and its buildings passed with flying colors. Some 16 nuclear reactors shut down instantly, as planned, as the earthquake strong motion exceeded on the order of 0.5 g, as measured by strongmotion seismometers within the buildings themselves. The reactors, including three operating reactors at Fukushima Dai-ichi (1F), Units 1,2, and 3, automatically inserted their control rods into the reactor core at 1446 Japan Time, terminating the neutron chain reaction, and reducing the thermal power output to that of the "decay heat" of the fission products themselves. With so much power generation suddenly off line, transmission-line power to the 1F site was lost, and emergency diesel generators (EDG) took over¹.

Let's look at a 14 April post by David Lochbaum².

11_16_2011 YKT Fukushima1a.doc Learning From Fukushima Dai-ichi Richard L. Garwin

¹ E.g., <u>http://allthingsnuclear.org/post/4609790167/what-happened-at-fukushima-dai-ichi</u>

² (of the Union of Concerned Scientists, former instructor at the U.S. Nuclear Regulatory Commission) http://allthingsnuclear.org/post/4609790167/what-happened-at-fukushimadai-ichi



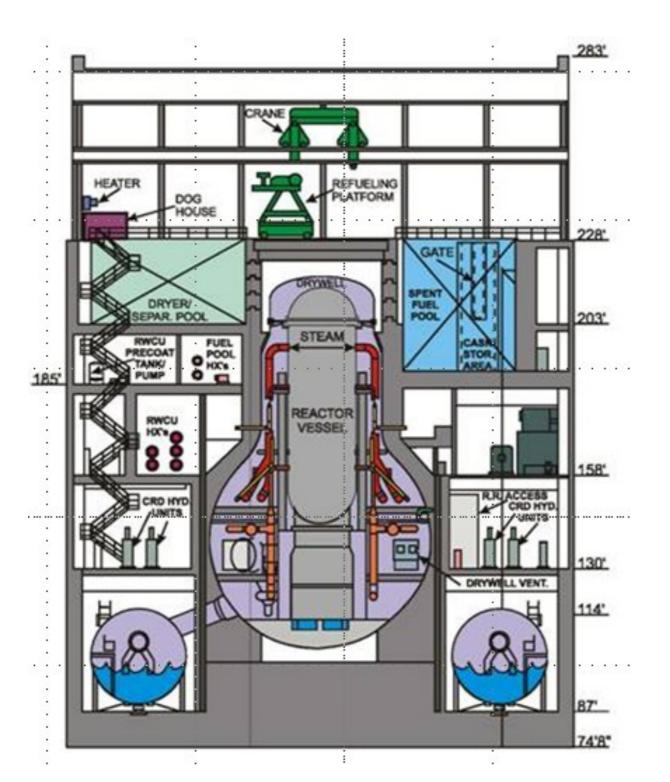
For the early boiling water reactors (BWR) of 1F with power outputs of 460 (1F1) or 784 (1F2-4) MWe (hence thermal power on the order of 1400 or 2400 MWt), electrically powered circulating pumps continued to cool the reactor pressure vessels and to reject the heat through heat exchangers to seawater. The reactors normally produced steam at about 950 psig (70 bar) and 540°F. Reactor 1F1 core comprised 69 tonnes of uranium in 400 fuel elements 435 cm long.

Some 41 minutes later, at 1527, an enormous tsunami struck Fukushima Dai-ichi in several waves with an inundation about 15 m above mean sea level. This was about a "500-yr" tsunami, but the seawall at 1F had been built to repel a 100-yr tsunami and it did nothing to retard the wall of water that flooded far inland, drowning 16,000 people and sweeping away another 4000.

The water almost instantly stopped the EDGs which were supplying Units 1-5 with power in the absence of grid power. With the grid and EDG power both gone, these reactors were dependent on their sets of lead-acid

batteries, like those in automobiles, which were specified to power the instrumentation (valves and lights and meters) of the site for 8 hrs. After that, there would be no light or instrumentation power, and under these conditions of "station blackout" (SBO) the circulation of water and the cooling of the reactor pressure vessel (RPV) would cease. But fission-product decay heat continued to boil water in the RPVs. In reality, the tsunami also flooded some electrical distribution boxes, so that neither EDG nor battery power was available in some of the units³.

³ See November 2011 INPO document, "Special Report on the Nuclear Accident at the Fukushima Daiichi Nuclear Power Station," at http://tinyurl.com/cw76fj5 _11/12/2011______11_16_2011 YKT Fukushima1a.doc



11/12/2011

7

Although steam from the RPV in reactors 1-3 no longer went to the main turbine and alternator, it did flow (for a time) either to an emergency "isolation" condenser (Unit 1) or, in Units 2 and 3, to drive a small auxiliary turbine that itself directly powered a recirculating pump to cool the reactor core. With the batteries exhausted or unavailable, the valves to the emergency turbine or isolation condenser could no longer be opened and with continued decay heat accumulating, the pressure in the RPVs rose until steam began to emerge from the overpressure relief valve near the top of each RPV, set to open at 1056 or 1080 psig.

The decay heat, initially at the level of about 7% of the operating thermal power, so ~ 100 MWt, sufficed to evaporate water at its latent heat on the order of 2 gigajoule per ton, or 180 tons per hour. Unit 1 was without reinjection of water into the reactor until about 0545 on 12 March, when the pressure in the RPV had dropped to some 98 psig, within the pressure capacity of a fire engine that began to inject fresh water via the "core spray" nozzles.

There was no control from the control room, because there was no electrical power or even lights, except for the illumination from cell phones and, ultimately, batteries that staff brought from their cars.

Working under the greatest difficulty, Tokyo Electric Power Company (TEPCO) staff staff rigged high-pressure injection of water from external pumps into the RPV, using a "feed and bleed" approach in order to replace water lost to steam and thus, they hoped, to maintain the water level above the top of the self-heating zone in the 5-m-long fuel rods. Fresh water tanks were soon emptied.

Unfortunately, the only water accessible in the necessary amounts was seawater, which is highly corrosive to the reactors, and contains about 1.3% sodium chloride (NaCl). Thus, at a rate that would stabilize at about 7 tons per hour or 168 tons per day into each of reactors 1-3, each RPV accumulated 2 tons of salt per day, initially in the form of brine and ultimately in the form of salt cake encrusting hot portions of the reactor and the bottom regions of the RPV, or so it is thought.

Before seawater cooling could be established, the water level in the RPVs fell low enough that the zirconium alloy (zircaloy) tubes cladding the uranium oxide pellets in the fuel overheated and reacted the steam filling the upper portion of the RPV, forming hydrogen which escaped with the vented steam but, unlike the steam, did not condense in the large waterfilled torus shown in the figure. The hydrogen pressure increased in the "drywell," which, in turn, needed to be vented to prevent its failure. The design pressure of the drywell (primary containment vessel, or PCV) was 62 psig (1F1) or 56 psig (1F2-3). The pressure in 1F1 had risen to 122 psig by 0230 on 12 March. To prevent failure of the PCV, it needed to be vented, but it was probably already leaking through seals or penetrations.

Unfortunately, although there are valves installed to conduct the vented gas to the tall stack, the valves seem not to have retained their position after the power failure, and hydrogen invaded the reactor buildings, including Building 4. There was no fuel in Unit 4's RPV because it had been shut down for refueling, with its fuel all transferred to

the elevated spent fuel pool (SFP) in Unit 4, where it was residing deep underwater, as was the case with the old spent fuel in Units 1-3.

There was much concern and uncertainty in Japan and in the world technical nuclear community that water had leaked or was leaking from the spent fuel pools, which were without circulating water cooling. If they had not leaked, there would have been several days of safety before the cooling by evaporation to the atmosphere would uncover the top of active fuel in the stored fuel elements. Major concern was warranted because the spent fuel pool every year receives 25% of a full core-load of spent fuel, so that there is about 6-10 times as much long-lived fission product content (e.g., 30-yr half-life Cs-137) as in an operating reactor core. Specifically, the RPV in Unit 1 was loaded with 400 fuel elements; Units 2-3 cores had 548 FE, and the SFPs of Units 1-4 have 292, 587, 514, and 1331 FE respectively. A common SFP at the site has 6375 FE, all out of the reactor for more than 18 months.

In the attempt to cool the spent-fuel pools, futile efforts were made to provide water by helicopter, until finally a low-tech solution was implemented in the form of ordinary "giraffes" used at high-rise building sites to deliver concrete to higher floors of the buildings under construction. These giraffes delivered water and not concrete, but there was continuing uncertainty about the temperature and the water level in the spent fuel pools. Unfortunately, initially only seawater was available and was used to prevent further disaster, but at the cost of an as yet unassessed corrosion problem of the fuel rods and assemblies.

THE PROBLEM OF WATER ACCUMULATION

For weeks some 20 tons per hour (480 tons per day) of water was pumped into the reactor pressure vessels to remove the decay heat and to prevent further evolution of hydrogen and fission products. Additional water was pumped to the spent fuel pools until circulation could be restored. This water input (including much of the condensed steam from the RPVs)

accumulated in the reactor buildings and the turbine buildings and in trenches among the buildings. It was apparent that this highly radioactive water would spill into the sea unless it was pumped into holding tanks. It is no small matter to dispose of 120,000 tons of such intensely radioactive water. Its radiation destroys seals and limits the technology that can be used. Some tanks at 1F have been emptied to accommodate some of this water. Large barge-tank reservoirs have been brought in, and TEPCO contracted with AREVA for ion-exchange decontamination of the water, with a stage of reverse osmosis (not usually required in the spent-fuel reprocessing facilities) in order to remove most of the salt from the water that is then decontaminated by a factor 100,000 or so. Much of the fission product radioactivity is taken out as highly radioactive resin, but the salt has been left as concentrated brine.

More recently, TEPCO has introduced an evaporator to convert the brines to solid waste for eventual burial as high-level waste, but that will take much research to provide a suitable containment system. It seems also that TEPCO may plan to skip the reverse osmosis process and move

directly to evaporation of the water; the problem will be to ensure that the content of radioactivity is low enough to release the steam to the atmosphere.

The damage done by the hydrogen explosion at 1536 on 12 March is evident in the figures, with massive destruction of Buildings 1, 3, and 4. Building 2 was spared, with only a blowout panel sacrificed. Not visible is the damage done by explosion debris to power cables, hoses, and fire engines that were connected to Unit 2 in an effort that might have saved that reactor's core from melting. This work had to be redone, and Unit 2 was just about prepared for venting the primary containment (dry well) to the atmosphere when at 1101 on 14 March, Unit 3 building exploded and the resulting highly radioactive debris damaged the hoses and fire engine that had been staged for seawater injection into the RPV of Unit 2; the venting valve for Unit 2's dry well was also rendered inoperative. By 1717 on 14 March, the water level in RPV 2 reached the top of the active fuel (TAF) and the staff prepared to vent the RPV to the dry well in order to reduce RPV pressure from 1035 psi to <100 psi so that fire trucks could

pump sea water into the RPV. By 1903 the RPV pressure had dropped to 91 psig, and efforts continued to vent the dry well to the atmosphere, which was achieved sometime between 0720 and 1125 on 15 March.



11/12/2011

11_16_2011 YKT Fukushima1a.doc Learning From Fukushima Dai-ichi Richard L. Garwin

With the venting of the hydrogen in Unit 1, fission products escaped into the environment as well, and the government of Japan (GOJ) at 0544 on March 12 extended mandatory evacuation to a 10-km radius, and later that day a 20-km radius—a region home to 78,000 people (including those

day a 20-km radius—a region nome to 78,000 people (including those within 10 km of an undamaged set of TEPCO reactors at Fukushima Daiini). A "stay-in-house" order was issued to those living within between 20 and 30 km of 1F, many of whom evacuated voluntarily. Under the conditions of severe tsunami damage in the region and disruption of normal local government services, there was little attention to living conditions of those who were ordered to stay-in-house. Regions where aerial survey jointly performed by GOJ and the U.S. government (USG) showed contamination above the Protective Action Guide (PAG) have also been subject to evacuation.

The EPA Protective Action Guide, cited in the box in the Figure reads, "If a person is in danger of receiving an external radiation dose greater than R Rem over Y years, the EPA recommends relocation until radiation

levels decrease." It should be noted that this is not an urgent action because the dose is received over Y years. Note also, that the figure charts the dose received from ground contamination after May 9, 2011. Because each sievert (Sv) of adult exposure corresponds to an added probability of death from cancer of about 5%,⁴ the 2-Rem (0.02 Sv) exposure over the first year for a person saying within the edge of the red boundary would connote about 0.1% lifetime additional probability of death by cancer for that one year of exposure. Per 100,000 people exposed, this would be about 100 additional deaths. Normal background radiation from rocks, cosmic rays, radon, and medical diagnostics contribute about 0.4 Rem per year (400 mRem or 4 mSv) to each person's exposure.

Thyroid cancer is a special hazard of reactor accidents in which the fuel's radioactivity reaches the public—in this case, particularly I-131. Radioiodine typically escapes early, with radioxenon. The thyroid gland (of humans and animals) avidly soaks up iodine, and in the environs of Chernobyl 6000 people have been diagnosed with thyroid cancer through

⁴ Board on Effects of Ionizing Radiation, BEIR-7, National Academies Press, 2006.

11/12/2011

2005, almost all of them successfully treated by removal of the thyroid, although they are then dependent on administration of thyroxin. According to a recent scientific paper⁵ the release from Fukushima Dai-ichi of Xe-133 (5.2 day half life) was 2.5 times as large as that from Chernobyl. In contrast, the emission of I-131 (8 day half life) was only about 10% that of Chernobyl. Much of the thyroid cancer at Chernobyl is thought to have arisen from the consumption of milk or milk products within days or weeks after the accident, with some from breathing I-131 from the invisible plume of radioactive material. I-131 uptake can be almost totally blocked by taking a potassium iodide (KI) pill (130 mg for adults; less for children) before the plume passes, and both the Japanese and U.S. government have a supply of such pills.

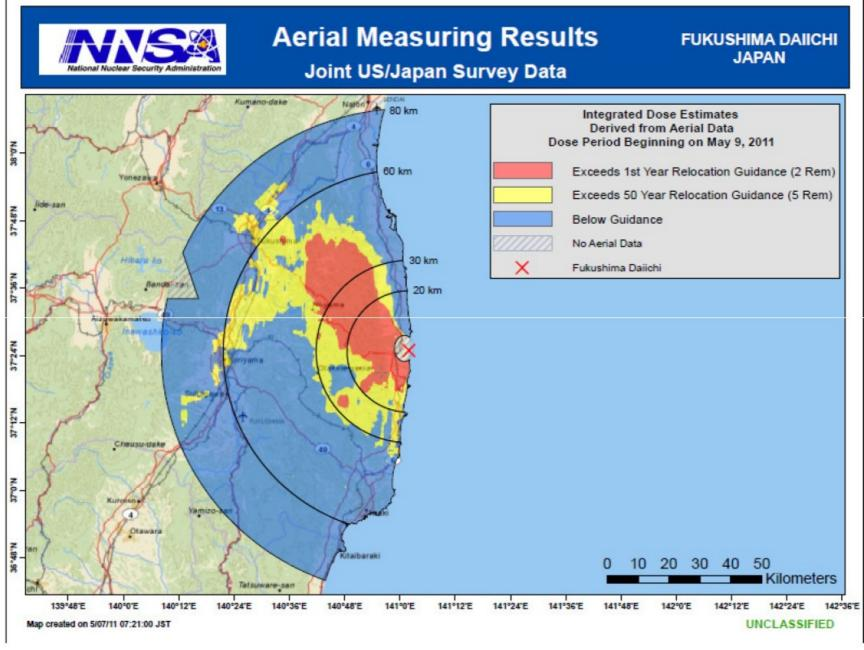
At Fukushima, 900,000 pills were distributed to local authorities on March 21, but not to the public because those within the evacuation area were already gone. Note that much of the radio iodine had already been vented by March 16, without apparent advice to the public in the

⁵ "Radionuclide release from Fukushima nuclear power plant," http://www.atmos-chem-phys-discuss.net/11/28319/2011/acpd-11-28319-2011.pdf _11_16_2011 YKT Fukushima1a.doc Learning From Fukushima Dai-ichi

potentially affected areas to used dried milk or pre-March-12 milk products, and to farmers to feed cows on stored hay..

11/12/2011

11_16_2011 YKT Fukushima1a.doc Learning From Fukushima Dai-ichi Richard L. Garwin



Learning From Fukushima Dai-ichi Richard L. Garwin 20

The destruction at Fukushima Dai-ichi and the emission of radioactive materials was a major trajedy. But a larger and broader tragedy had already occurred. Some 20,000 souls had been killed by the tsunami, 16,000 drowned on land and 4000 probably swept to sea. This is totally unlike the earlier power reactor accidents at Windscale in England (1957), at Three-Mile Island in Pennsylvania (1979), or at Chernobyl in the Ukraine (1986), which had occurred without any external disruption. The details of the 1979 and 1986 accidents are detailed for instance in my 2005 book with Georges Charpak and Venance Journé⁶ and in English in 2001⁷.

At Three-Mile Island, the reactor core of Unit 2 (Unit 1 was unaffected) melted, and much of its load of radioactivity escaped from the reactor pressure vessel into the reactor building housing the pressurized water reactor (PWR) and into an auxiliary building. But only radioactive xenon and some iodine escaped from the reactor stack, and almost none was deposited on the ground. It is estimated that exposure from the passing

Learning From Fukushima Dai-ichi

⁶ "De Tchernobyl en tchernobyls," by G. Charpak, R.L. Garwin, and V. Journé, (Odile Jacob, 2005)

⁷ "<u>Megawatts and Megatons - A Turning Point in the Nuclear Age?</u>" by R.L. Garwin and G. Charpak, Alfred A. Knopf, Publisher, New York, October 2001. <u>11/12/2011</u> <u>11_16_2011</u> YKT Fukushima1a.doc

cloud to the population at large totaled 20-40 person-sieverts (p-Sv) which at the rate of 0.05 lethal cancer deaths per p-Sv corresponds to an expected cancer death toll of one or two, among the millions of natural cancer deaths expected within the lifetime of those exposed to the small amount of radioactivity in the passing cloud. At Chernobyl, the world exposure has been documented as some 600,000 p-Sv, corresponding to a lethal cancer death toll of some 30,000 people. I provide here for reference a figure from a 2005 paper on comparative risks of various energy technologies⁸.

⁸ "Accident Risks in the Energy Sector: Comparison of Damage Indicators and External Costs" by S. Hirschberg, P. Burgherr, A. Hunt,

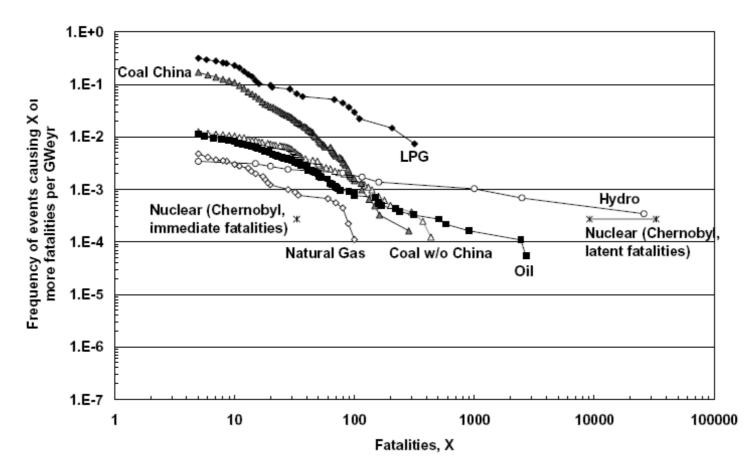


Figure 4: Comparison of frequency-consequence curves for full energy chains in non-OECD countries with partial reallocation for the period 1969-2000. The curves for coal w/o China, coal China, oil, natural gas, LPG and hydro are based on historical accidents and show <u>immediate</u> fatalities. For the nuclear chain, the <u>immediate</u> fatalities are represented by one point (Chernobyl); for the estimated Chernobyl-specific <u>latent</u> fatalities lower and upper bounds are given.

11/12/2011

11_16_2011 YKT Fukushima1a.doc Learning From Fukushima Dai-ichi Richard L. Garwin At every level, the earthquake and tsunami must have impaired the response to the accident at 1F. The workers must have been concerned not only about their own safety but especially about the fate of their families. Almost all of the personal dosimeters were lost to the tsunami. And government at the local level was largely nonfunctional. At the national level, the concerns were understandably dominated by the earthquake and tsunami, and not by some possible damage to reactors.

In this brief talk, I can only touch on another urgent need, as mentioned in my June 2010 article.⁹ This is the analog of a Geographic Information System (GIS) in wide use for multiple layers of information about urban utilities ranging from the location of gas pipes, to electricity nets, to telephone numbers and street addresses. Another layer should be added, in real time following an accident, which would be the local radiation exposure rate, in mSv per year (normal background is 3 mSv per

⁹ R.L. Garwin, "A Nuclear Explosion in a City or an Attack on a Nuclear Reactor," *The Bridge*, Vol. 40, No. 2, pp 20-27, Summer 2010, http://www.nae.edu/File.aspx?id=19815.

year), and also the level of ground contamination, closely related to the radiation level.

In addition, without waiting for an accident, approximate shielding factors against local radiation should be calculated and recorded for easy retrieval in case of need. Access would be by the ubiquitous Web browser available not only on PCs but on smartphones and other handheld computer systems.

Feeding such an information system following a disaster (and practiced often before!) should be an automated Airborne Monitoring System (AMS) which could consist of a substantial number of 10-kg drone aircraft carrying crude radiation detectors such as NaI crystals viewed by a detector, that from an altitude of 500 m in open terrain (1000 m in high-rise cities) could readily map the averaged contamination on the ground and the derived average dose. See¹⁰

¹⁰ http://www.spyplanes.com/pages_new/products.htm

BAT 3 UAV



Bat 3 is a complete man-portable UAV system that operates autonomously from unimproved areas and delivers high quality video imagery. A ready-to-fly aircraft with launch catapult, standard sensor payload, and complete ground station is available starting at US \$52,000. The Bat 3 UAV has a wingspan of 6 feet, weighs only 19 to 25 pounds, and can fly for up to 5 hours (8 with optional wing tanks). Download PDF File.

Features

Georeferenced imagery Fully autonomous missions Small system footprint Operations from unimproved areas Low cost - Starts at \$52,000

The Bat 3 is a 20-lb class UAV that seems to fit the description. These could be used for routine patrol of the Fukushima area at a non-interfering altitude of 1 km or 2 km, or at considerably lower altitude in order to resolve individual radiation sources.

Ultimately, they could be used to patrol populated areas such as Tokyo in order to provide a contamination map that would in large part reassure the public and guide any precautionary measures. The aircraft provide "georeferenced imagery" or (in our case) georeferenced counts of nuclear radiation. How this would actually be used depends on the database to which it is supplied and the access of authorities and the public to that database.

Similar detectors carried on buses or taxi cabs or street-cleaning machines could supplement this over days or weeks (except in the case of nuclear explosion) with information on each and every street to provide refined data to guide decisions by individuals and by the authorities. From the beginning of the Fukushima Dai-ichi crisis, U.S. government entities asked the National Atmospheric Release Advisory Center (NARAC) at LLNL for projections of the radiation exposure from assumed releases at 1F. Because the radiation measurements at 1F were unavailable because of lack of electrical power, absolute estimates were not available, but relative projections could be made.

The GOJ had a tool for this purpose as well, SPEEDI (System for Prediction of Environmental Emergency Dose Information), but it was not initially used because there was no agreement on the source term—the amount and type of radioactive material released from 1F. It wasn't until May 3 that the SPEEDI results were publicly available.

Finally, we may hope to bring some rationality into such blunt tools as mandatory evacuation, which itself is said to be as traumatic as a divorce or the death of a loved one, which costs should be quantified and balanced against the reduction of damage due to radiation in case one remains in the contaminated area. Taking the "50-yr" committed dose of 5 Rem at the outer edge of the yellow, which corresponds to 0.25% additional probability of death by radiation-induced lethal cancer, one needs to compare with the 20% probability of death by cancer in the same population not exposed to radiation. With the exception of the Nuclear Regulatory Commission, the U.S. government for planning purposes values a premature death at \$5 million, so that an exposure to 5 Rem

would indicate a cost of $0.25\% \times $5,000,000 = $12,500$. Surely the population should have the opportunity to judge whether they would prefer to remain in the contaminated area and receive compensation in this amount, or be relocated, which would cost the state far more.

On the other hand, the government of Japan for a short time relaxed the environmental exposure limit for children from 1 to 20 mSv/yr (2 Rem/yr), in order that they should be able to continue to receive schooling at sites that would otherwise require evacuation. This edict was soon reversed after public protest and the resignation of Prof. Toshio Kosako, a radiation expert and an appointee of Prime Minister Naoto Kan. The government also stated that it would pay for the cleanup of the soil on school grounds.

COMMENT ON THE EVENTS OF FUKUSHIMA DAI-ICHI

In describing the course of the accident at Fukushima Dai-ichi, and some of its consequences thus far, it is apparent that the situation was much

exacerbated by the general disaster in that area of the earthquake and tsunami.

The GOJ did provide much information on the Internet, although not in readily accessible form, either by public safety specialists or by the general public. The job was complicated by power failures and by the fact that many residents did not have their computers. In Chapter 9 of a major document¹¹ published by the Office of the Prime Minister, "kantei," the GOJ expresses itself on communications and messaging:

"While monitoring data has been quickly publicized, we need to come up with some ways to promptly communicate necessary information to the sufferers who want to obtain information but do not have access to the Internet due to power failure in such a case as combined emergency with natural disaster."

¹¹ <u>http://www.kantei.go.jp/foreign/kan/topics/201106/pdf/chapter_ix.pdf</u> Also, <u>http://www.kantei.go.jp/foreign/kan/topics/201106/iaea_houkokusho_e.html</u>

and,

"The main channel of information provision has been through the mass media, which has transmitted press conferences and press releases to residents in the surrounding area, general public in Japan and international community. Hence, it is important to identify the needs of the mass media in addition to adequately communicate what people want to know. For example, when a hydrogen explosion occurred at reactor building of Units 1 and 3, television broadcast it almost real-time. The mass media strongly requested the ERC right after the explosion for an explanation of the accident by someone with appropriate knowledge in front of the camera about what really happened there and how the explosions would affect the reactors and so on. However, because it took time to verify the related facts, their needs were not always satisfied. As this issue is liable to be involved with trade-off between swiftness and accuracy, it would have been appropriate to develop a manual to respond to such situations in advance."

I have quoted only two paragraphs, one concerned with the mechanical problem of reception of information, and the other with both substance and presentation.

In addition to the Internet, urgent messages such as the demand for evacuation were pushed by telephone, but much of the telephone service was disrupted, both to residents and to public officials. And, recall, the public was faced with clear and present disaster from the tsunami, with an uncertain number of tens of thousands of people lost at the time—not whether there might be tens of thousands of deaths eventually, but how many had actually occurred.

In previous documents, the PMP-MTA¹² has discussed in great detail the formulation of messages in regard to pandemics ("Personal Protective Measures" in particular), the testing of those messages for understandability and effectiveness, and also for the degree to which they can be adopted.

As for format and presentation, for the most part the mechanisms envisaged by the PMP were Web based, in order to have the information available when needed, without having it lost or outdated in homes or offices.

As technology has advanced, it is now feasible to guard against loss of communications (but not necessarily of power); or the latest version of the emergency-communications document could be routinely downloaded into the home and office PCs, so that it would be available if communication lines were down or overloaded. To guard against temporary loss of power, the same capability should be and is available via (battery operated) smartphones and tablets.

Major questions are whether families will indeed have emergency kits and whether they will practice access to the emergency communication sites.

IMPACT OF FUKUSHIMA DAI-ICHI ON THE WORLD NUCLEAR POWER PROGAM

An example of potential response is a "90-day study" by the staff of the U.S. Nuclear Regulatory Commission which draws lessons for improving the safety of U.S. nuclear reactors¹³. The Chairman of the NRC has called for rapid implementation of most of the recommendations, but the other four NRC commissioners in testimony to the U.S. Congress seem to advocate extended delay.

Non-governmental organizations in the U.S. had also provided their views, and now their response to the 90-day NRC study. In particular, the Union of Concerned Scientists (UCS) which provided timely and substantive information as the 1F crisis evolved, takes issue technically with some of the detailed recommendations¹⁴ and calls attention to its own broader set of issues¹⁵, including that the NRC set similar priorities on its

¹³ http://pbadupws.nrc.gov/docs/ML1118/ML111861807.pdf

¹⁴ http://www.ucsusa.org/assets/documents/nuclear_power/UCS-Response-to-NRC-90-day-recs-8-1-11.pdf

¹⁵ <u>http://www.ucsusa.org/assets/documents/nuclear_power/ucs-rpt-nuclear-safety-recs.pdf</u>

¹¹_16_2011 YKT Fukushima1a.doc Learning From Fukushima Dai-ichi

own performance in regard to safety as it does in regard to timely action on management and contract issues.

11/12/2011

11_16_2011 YKT Fukushima1a.doc Learning From Fukushima Dai-ichi Richard L. Garwin

APPENDIX

CONTINUING GROUND RADIATION SURVEY by a fleet of GPS-guided aircraft with data telemetered to populate a Geographic Information Service (GIS) database:

In more detail, within the Permanent Monitoring Panel on Mitigation of Terrorist Acts (PMP-MTA) we have long discussed a capability to use small UAVs to monitor from the air radioactive contamination of the ground, to guide public health measures such as evacuation, "remove your shoes when entering the house", and the like. This would have been very useful in case of an incident involving a radiological dispersal device (RDD), and it will surely be valuable in the aftermath of Fukushima. The attenuation length in air¹⁶ for a typical gamma ray of 1-MeV energy is 15.7 grams per sq cm, and at sea level air density of 1.3 mg/cc, an aircraft patrolling 1 km above ground level is shielded by 130 g/sq cm, or 8.3

¹⁶ http://physics.nist.gov/PhysRefData/XrayMassCoef/ComTab/air.html

11/12/2011

¹¹_16_2011 YKT Fukushima1a.doc Learning From Fukushima Dai-ichi

mean free paths (MFP). So a signal from a 2-inch cube of NaI radiation detector might appear to be attenuated by a factor 3900 from what it would be at ground level. A contamination level of 1 R/yr at ground level¹⁷ is 100 erg/g-yr and for a 1-MeV gamma ray (1.6×10^{-6} erg/MeV) this corresponds to 66 x 10^{6} MeV/g-yr. Per second this is 2.20 MeV/s-g and for a 2-inch NaI cube, we need to multiply by about 250 to find that we have about 550/s counting rate from the contamination at ground level. At flight altitudes, this is much suppressed.

For instance, at 1000-m above ground level (AGL) the suppression would appear to be by a factor 3900, to about 0.14 c/s; at 500-m altitude, the attenuation could be only $e^{-4.15}$ or 62, so the count rate would be about 8.7c/s. At a mapping altitude of 500 m, the UAV would need to be warned about the location of radio transmitting towers.

¹⁷ For comparison, "First Year DRL (Derived Response Level): If a person is in danger of receiving an external radiation dose greater than 2 Rem during the first year, the EPA recommends relocation until radiation levels decrease. This is not an urgent action because the dose is received over a full year. "

In reality, for a non-collimated detector with poor energy resolution, we should use the energy-absorption coefficient, for 1-MeV photons given by NIST [6] as only 28 g/sq-cm, so that the count rates would be much higher at altitude-- specifically, about 5.5 c/s at 1000-m and 55 c/s at 500-m AGL (above ground level).

Because the detector is essentially nondirectional, there is an averaging over an area of linear size comparable with the patrol altitude. And the extrapolation to ground level depends on not only the altitude of the aircraft but the altitude of the terrain below, which, is readily available from Google Earth,